

MEMORANDUM Comfort Lake-Forest Lake Watershed District

Date:	September 15, 2023
То:	CLFLWD Board of Managers
From:	Mike Kinney, District Administrator
Subject:	Project Presentation to Lower St. Croix Policy
	Committee



Background/Discussion

The Comfort Lake-Forest Lake Watershed District has been asked to give a presentation to the Lower St. Croix (LSC) River Basin Watershed Partnership Policy Committee (PC) on the Sunrise River-Highway 61 Wetland Enhancement Project. The presentation is scheduled for the Policy Committee's October 23rd regular meeting. Manager Anderson asked staff to present the proposed presentation slides to the CLFLWD Board beforehand. The purpose of this agenda item is for staff to share the presentation.

Attached:

Presentation Slides



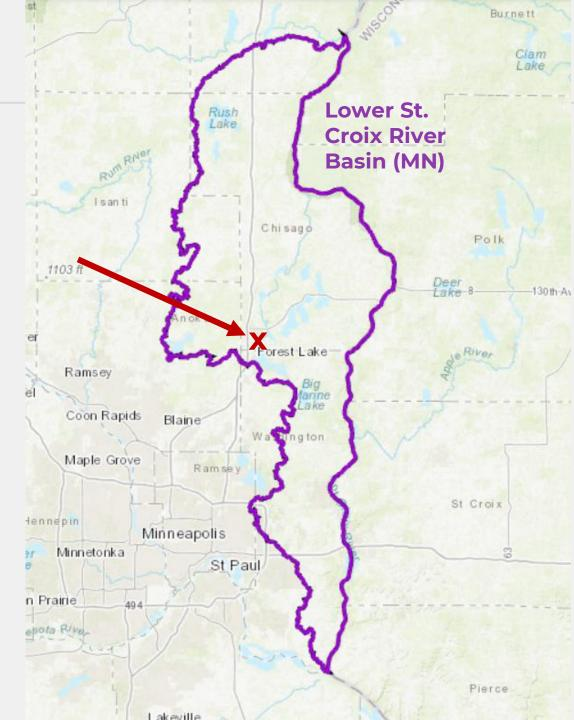
Sunrise River (Highway 61) Wetland Enhancement A Chisago County Petition Project

Comfort Lake-Forest Lake Watershed District





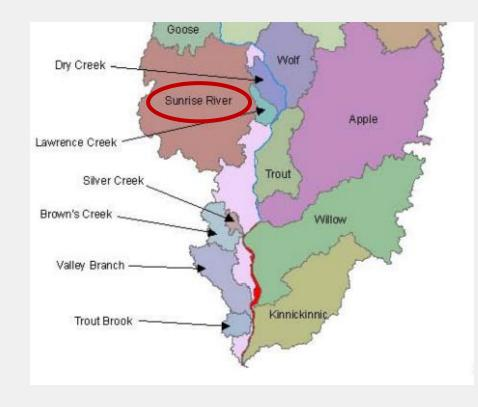
- Comfort Lake-Forest Lake Watershed District
- Southern Chisago County
- Adjacent to Sunrise River
- Downstream of Forest Lake, upstream of Comfort Lake
- Sunrise River ultimately flows to St. Croix River

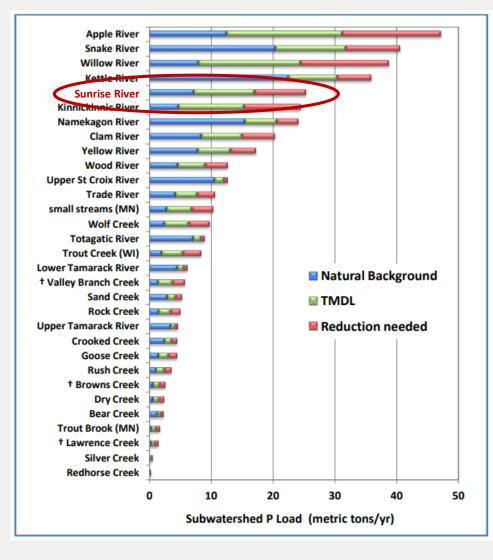


Comfort Lake-Forest Lake Watershed District | Sunrise River Wetland Enhancement



TMDL Phosphorus Load Reduction for Sunrise River = 8,303 lb/yr (33% reduction needed)



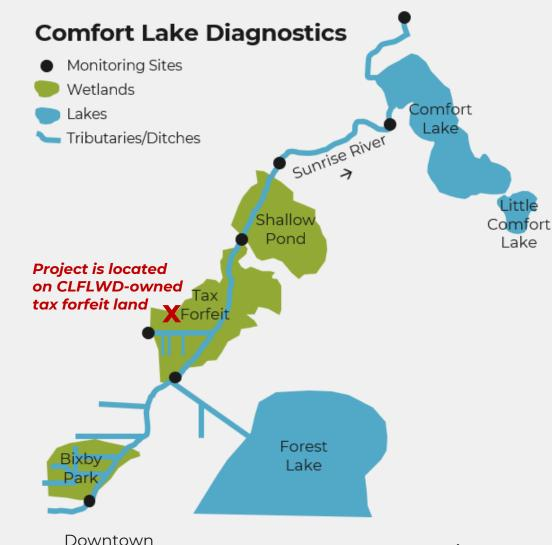




Comfort Lake Diagnostic Study

Complex Sunrise River corridor system

- Ditches
- Wetland complexes
 - Shallow Pond wetland complex is currently a major phosphorus sink, but not enough to fully protect downstream water resources
- Residential, commercial, and rural land uses



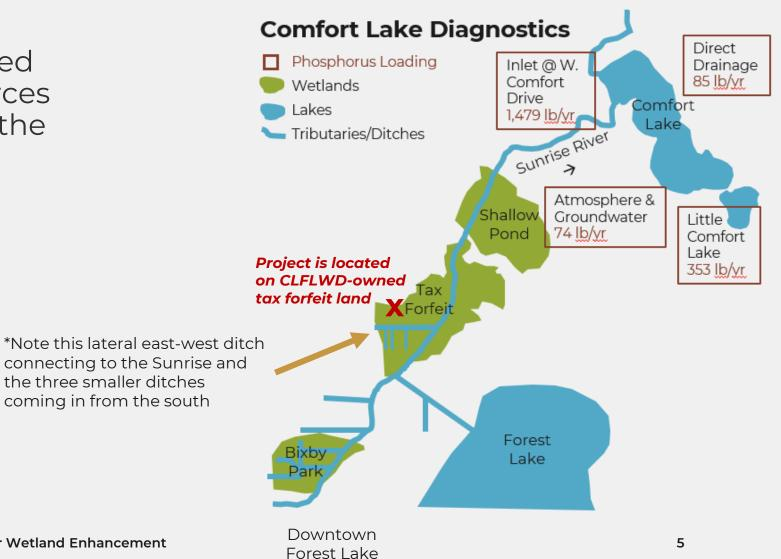
Forest Lake

4



Comfort Lake Diagnostic Study

- Diagnostic Study identified phosphorus loading sources and targeted projects in the watershed
 - Bixby Park
 - Tax Forfeit Land
 - Shallow Pond





Why this project?



Phosphorus

- ID'd in multiple targeting studies
- Treat large P load from urbanized Forest Lake and Heims Lake drainage ditch
- 89 lb/yr P reduction for Sunrise River



Multiple Benefits

- 51,000 lb/yr sediment reduction (73% decrease)
- Nitrogen (30% decrease)
- Heavy metals (70% decrease)
- Flood storage (18 ac-ft increase)
- Habitat improvement



Other Factors

- District-owned, tax forfeited property
- Sequential w/ Bixby Park and other projects
- Good cost-benefit



Timeline Highlights

This project has evolved since its original conception in 2012, but remains true to the original spirit – address excess nutrient loading in this degraded system.



Sunrise River	Sequential	Clean Water
Flowage Study	Process	Fund Grant App
2012	2012-2017	2019
Chisago County petition. Study ID's pollution hot spots and projects.	Implemented projects upstream (e.g., Bixby Park, Target Store).	Successful grant application. Estimated project cost: \$600,000.
Feasibility	Contract	Project
Complete	Bidding	Construction
2022	2022	2022-2023



Financial Highlights

Several funding and financing avenues were sought. The project budget changed drastically over time, but the cost-benefit remained very good.



Clean Water Fund Projects & Practices	Lower St. Croix Partnership WBIF	Section 319 Small Watershed Focus
\$492,000 (30%)	\$300,449 (19%)	\$100,000 (6%)
CLFLWD Levy	Clean Water Partnership Loan	Total Project Cost
\$727,551	Local share financed	\$1.62 million
(45%)	through loan and ultimately repaid w/ levy	Est. 30-yr lifetime cost: \$1.67 million
		Lifetime cost-



During and Post-Construction - Weir



Construction – February 2023

Post-Construction – July 2023



During and Post-Construction - Aerial



Construction – February 2023

Post-Construction – September 2023

Comfort Lake-Forest Lake Watershed District | Sunrise River Wetland Enhancement



Aerial videos of construction (February 2023) and post-construction (September 2023) will be presented.